

ACN 103 367 684

ASX Code: RDM

Red Metal Limited is a minerals exploration company focused on the exploration, evaluation and development of Australian copper-gold and basemetal deposits.

Issued Capital:

245,591,743 Ordinary shares

18,325,000 Unlisted options

Directors:

Rob Rutherford Managing Director

Russell Barwick Chairman

Joshua Pitt Non-executive Director

RED METAL LIMITED

Level 15 323 Castlereagh Street Sydney NSW 2000

Ph: +61 2 9281 1805

info@redmetal.com.au www.redmetal.com.au

MARCH 2022 QUARTERLY REPORT 28 APRIL 2022

HIGHLIGHTS

CORPORATE

Maronan Metals Spinout, QLD, Silver-Lead & Copper-Gold

- Initial public offer closes fully subscribed and raises \$15 million.
- Quotation on the ASX to commence on Friday 29 April 2022.

ALLIANCE WITH OZ MINERALS

Yarrie, WA, Copper-Gold-Cobalt

- Advanced processing and interpretation of recent airborne electromagnetic and magnetic data defines several priority targets.
- Includes Havieron-like magnetic targets along trend from Rio Tinto's Winu discovery.
- Heritage surveying in preparation for drilling scheduled later in 2022.

Gulf, QLD, Copper-Gold

• Focus on land access for follow-up programs.

RED METAL FUNDED PROJECTS

Gidyea, QLD, Copper-Gold

• Passive seismic over new IOCG targets to commence May 2022.

Corkwood, QLD, Copper-Gold

• Trial magnetotelluric survey completed, processing underway.

Mount Isa Inlier QLD

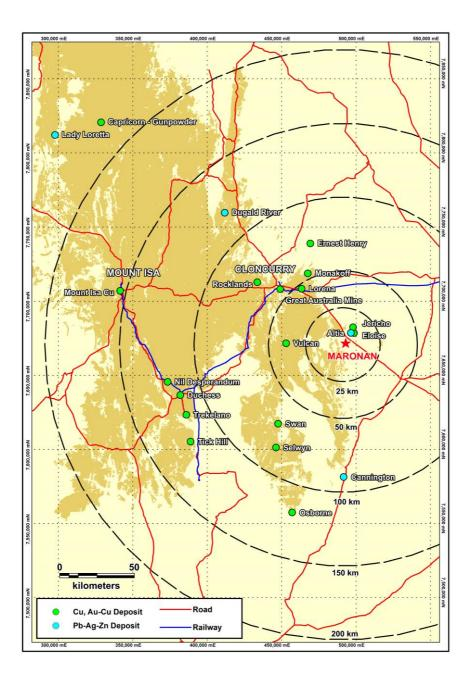
CORPORATE

Maronan Metals Spin Out: Silver-Lead & Copper-Gold

The initial public offer under the Maronan Metals Limited (ASX: MMA) prospectus closed fully subscribed and successfully raised the maximum of \$15 million.

MMA has been admitted to the Official List of the ASX and quotation of MMA shares will commence on Friday 29 April 2022.

On listing Red Metal will hold 50% of the issued shares of MMA (escrowed for two years).



[Figure 1] Maronan Project: Location relative to known mines and advanced projects in the Mount Isa Inlier.

GREENFIELDS DISCOVERY ALLIANCE WITH OZ MINERALS (ASX: OZL)

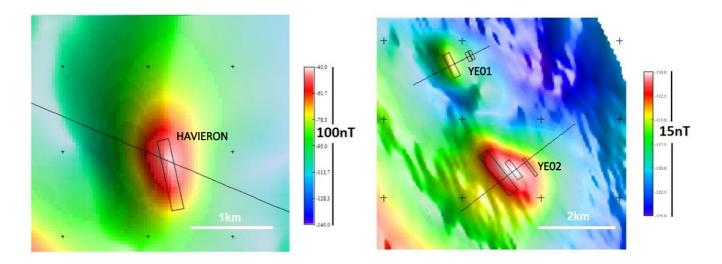
Yarrie Project: Copper-Cobalt, Copper-Gold

Paterson Province WA

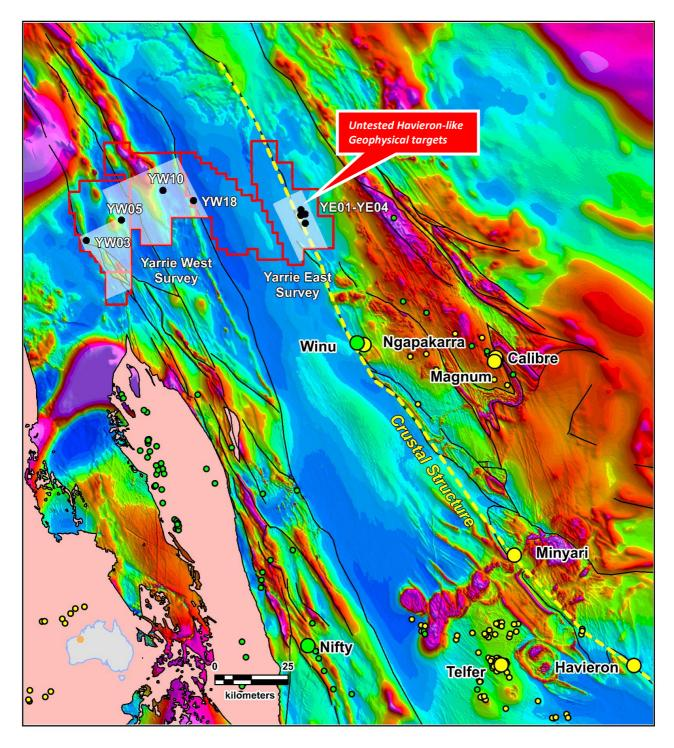
Advanced processing of new airborne electromagnetic and magnetic data recently flown over Red Metal's Yarrie project has enabled the interpretation of several high-priority geophysical targets for follow-up exploration (Figure 3, also refer to Red Metal ASX announcement dated 19 April 2022).

Of particular interest are two Havieron-like, magnetic bulls eye targets YE01 and YE02 located just 45 kilometres along trend from Rio Tinto's Winu copper and gold discovery (Figures 2 to 3). Regionally, these targets appear to occur along the same crustal structure that controls the Winu, Ngapakarra, Minyari and Havieron deposits (Figure 3) and are situated along the same high gravity ridge as Winu.

Preparations for heritage surveying in anticipation of drilling later in 2022 are underway.



[Figure 2] Comparison of magnetic response of Havieron (left) with target YE01 and YE02 (right): Sectional, 2D modelling of the 55nT magnetic anomaly over Havieron predicts a depth below surface of 560m for a body with a width of 140m and a magnetic susceptibility of 0.12 SI units. Modelling of the 10-20nT anomaly over Red Metal's YE02 target predicts a depth below surface of 570m for a body with a width of 274m and a magnetic susceptibility of 0.012 SI units.



[Figure 3] Paterson Province Yarrie Project: Magnetic imagery overlain by the recently flown airborne electromagnetic and magnetic survey areas (frosted white) showing the Nifty mine, Telfer mine, new Winu and Haverion discoveries and Red Metal's Yarrie tenements (red line). Priority geophysical targets are labelled YE1-YE04 on the Yarrie East survey and YW03, YW06, YW10, YW18 on the Yarrie West survey. The Yarrie East targets are interpreted by Red Metal to occur along the same crustal scale structure (dashed yellow line) as the Havieron, Minyari, Winu and Ngapakarra deposits. Copper-cobalt or copper-gold major deposits and occurrences (green circles); gold or gold-copper major deposits and occurrences (yellow circles). Note the exposed basement terrain of older Archaean rocks (buff coloured polygon).

TARGET

RDM ASX Quarterly March 2022

Mount Isa Inlier QLD

Proof-of-concept drill tests on two magnetic targets were completed on the Gibson's Tank tenement last quarter (refer to Red Metal ASX announcement dated 27 January 2022).

Gulf Project: Copper-Gold

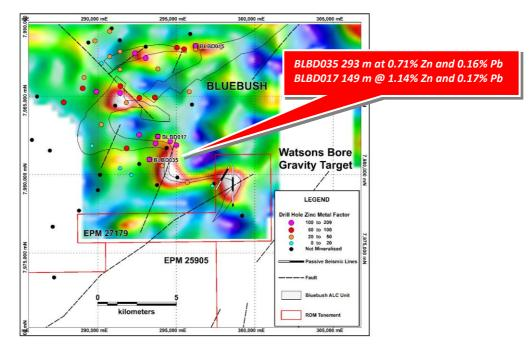
Drill hole GTK2101 on the combined high magnetic and high gravity target GT07 intersected a 44.4 metre interval from 486.6 metres of hydrothermal ironstone and breccia within a deformed felsic volcanic sequence that defines the source to the geophysical target (Figure 4). The ironstone contains weakly disseminated copper sulphides that returned low copper assay values ranging from 0.008% to 0.34%.

Exploration next quarter will focus on obtaining land access approvals for consideration of follow-up work programs.

[Figure 4] Gulf Project: Gibson's Tank total magnetic image with residual gravity contours showing target numbers and recent drill hole locations GTK2101 and GTK2102.

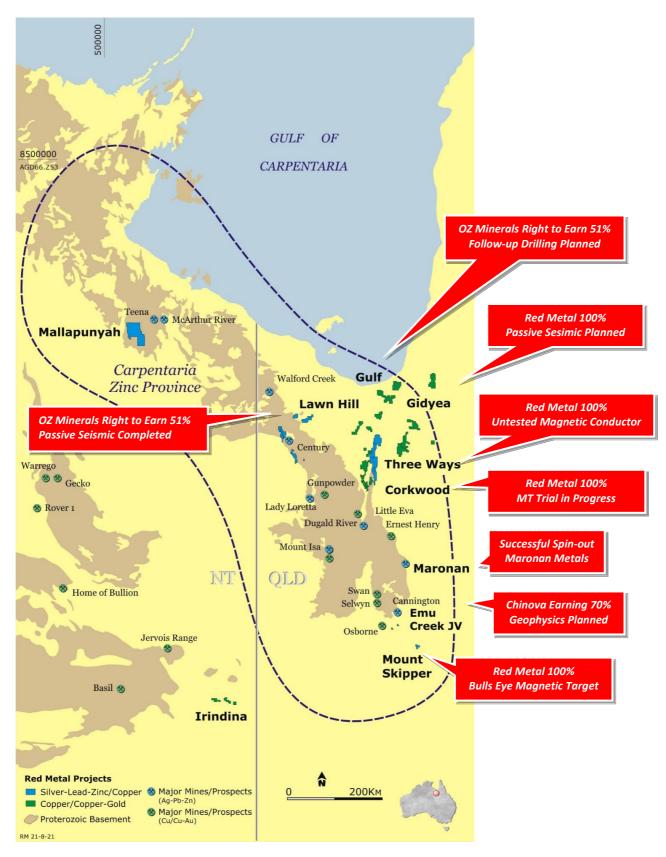
Lawn Hill Project: Zinc-Lead-Silver & Copper-Cobalt

Last quarter a passive seismic technique was trialed over a previously untested gravity anomaly on the Watsons Bore tenement (Figure 5). This target offers potential for a large stratabound or structure-controlled zinc-lead-silver deposit and further work is being considered by the Alliance with OZ Minerals.

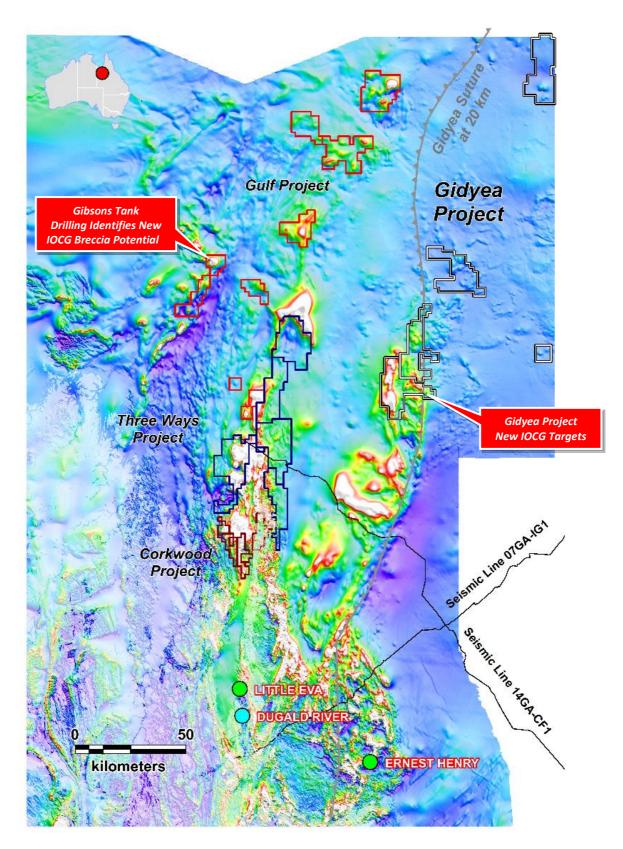


[Figure 5] Lawn Hill Project, Watson Bore tenement: Vertical gradient gravity imagery over the Bluebush area showing historic drill holes and thematic zinc metal factor (zinc weight % times intercept metres), the untested Watson Bore gravity target on Red Metal's EPM27179 and the recently completed passive seismic lines.

Mount Isa Inlier QLD



[Figure 6] Northwest Queensland and Northern Territory: Major deposits and Red Metal tenement locations.



[Figure 7] Three Ways (dark blue), Gulf (red), Gidyea (white) and Corkwood (brown) Projects: Total magnetic intensity image highlighting regional project locations and the interpreted projection of the Gidyea Suture at 20 kilometres below surface. Regions of exposed or outcropping geology highlighted as white translucent areas.

RED METAL FUNDED PROJECTS

Gidyea Project: Copper-Gold

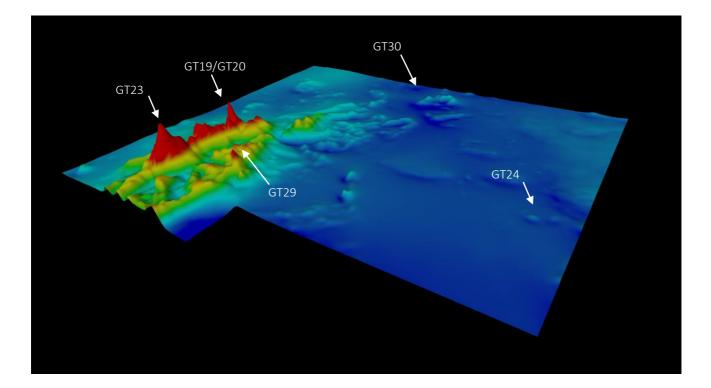
Mount Isa Inlier QLD

The new Gidyea project targets several standout regional geophysical anomalies in an under explored extension of the Cloncurry terrain in Northwest Queensland which offer scope for the discovery of large Iron Oxide Copper-Gold (IOCG) breccia systems (Figures 7 and 8).

Processing and interpretation of the Company's new gravity data (4281 stations) in combination with the regional magnetic data has allowed Red Metal's exploration team to interpret a variety of new IOCG plays (refer to Red Metal ASX announcement released 14 October 2021).

Of particular interest are the standout magnetic targets GT19, GT20 and GT23 which have a similar geophysical expression and general geological setting to the large Ernest Henry copper-gold mine 100 kilometres to the south (Figure 8). High gravity targets GT29, GT24 and GT30 also offer scope for other styles of IOCG mineralisation associated with dense hematite, iron sulphide or iron silicate minerals.

Passive seismic survey lines designed to image the depth to basement enabling more precise geophysical modelling are on schedule to begin next quarter. Land owner access negotiations in preparation for drilling are in progress.



[Figure 8] Gidyea Project: 3D oblique topographic view facing northwest of the total magnetic intensity image (top). Key magnetic and gravity targets considered prospective for IOCG breccia deposits are labelled.

Mount Isa Inlier QLD

Corkwood Project: Copper-Gold

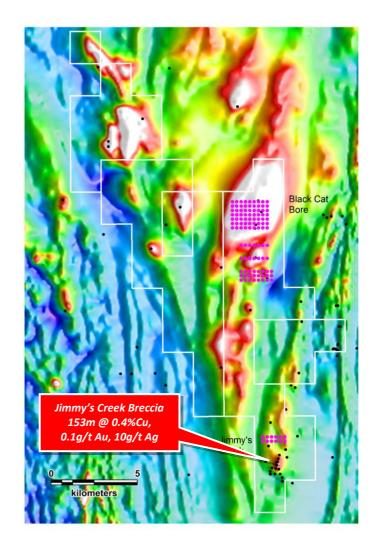
An innovative, high resolution, magnetotelluric survey was completed over the Black Cat Bore magnetic complex this quarter. Processing and interpretation are in progress.

Following the successful first trial of magnetotelluric surveying over the Jimmy's Creek breccia mineralisation, Red Metal was awarded a \$130,000 collaborative exploration grant by the Geological Survey of Queensland to trial its use as a drill targeting tool for copper-gold mineralisation over the large Black Cat Bore magnetic complex (Figure 9).

The Corkwood project is situated about 100 kilometres northwest of Evolution's large Ernest Henry copper-gold mine and about 60 kilometres north of the advanced Little Eva copper-gold deposit (Figures 7). Historic exploration drilling over the project has identified favourable porphyritic volcanic alteration, trace-element host rocks. geochemistry and low-grade copper and gold mineralisation typical of that observed in the halo surrounding the large Ernest Henry breccia deposit.

At the Jimmy's Creek prospect, the porphyritic volcanic units are brecciated and host wide zones of low-grade copper, gold and silver mineralisation: a good indicator of the potential for these styles of deposits elsewhere in the district. Better intercepts include 211 metres at 0.33% copper with 0.16 g/t gold and 153 metres at 0.41% copper with 0.1 g/t gold plus 10 g/t silver which included 32 metres at 1.16% copper with 0.3 g/t gold (refer Red Metal ASX announcement dated 21 March 2011).

[Figure 9] Corkwood Project: Total magnetic intensity image highlighting the recently surveyed magnetotelluric stations (pink circles) and historic drill holes (black circles).

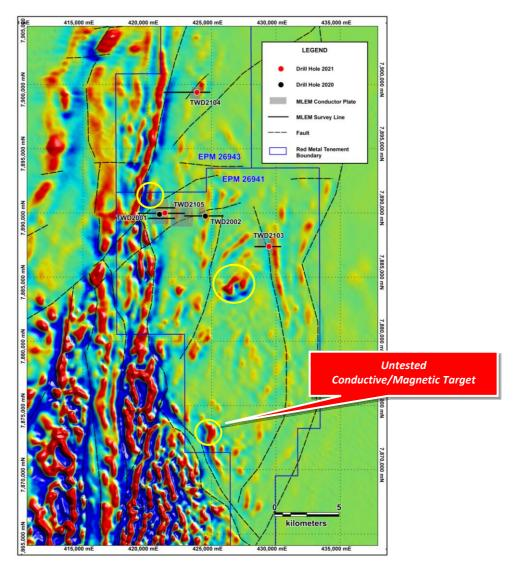


Three Ways Project: Copper-Cobalt-Gold

Mount Isa Inlier QLD

This quarter OZ Mineral withdrew the Three Ways project from the Greenfields Discovery Alliance.

Last field season, proof-of-concept drill tests of three high conductivity targets successfully intersected stratigraphic sulphides that explained the anomalies. Although no significant assays for base and precious metal mineralisation were encountered the heavily sulphidic and graphitic sequences are favourable host rocks for structure-controlled styles of copper mineralisation. A follow-up program directed towards more discrete, structure controlled, geophysical targets is being considered by Red Metal (Figure 10).



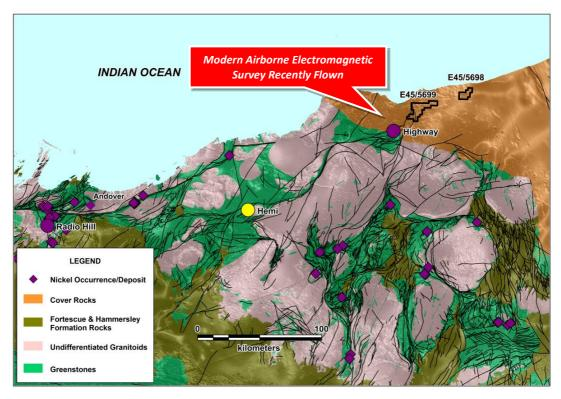
[Figure 10] Three Ways Project: Vertical gradient magnetic image showing moving loop ground electromagnetic lines, the 2020 drill holes TWD2001 and TWD2002 and the 2021 drill holes TWD2104, TWD2104 and TWD2105. Discrete magnetic targets adjacent to large structures are being considered for their copper potential.

Pardoo Project: Nickel-Copper & Gold

Pilbara Craton WA

A modern airborne electromagnetic survey was flown over the project last quarter. Advanced processing and interpretation of the new data is continuing.

The Pardoo project targets magmatic nickel-copper and Hemi-style gold deposits along the northwest margin of the Pilbara Craton where it extends under younger sedimentary cover (Figure 11). This project takes in several shallow covered magnetic targets located along strike from the known Highway nickel and copper deposit (50Mt @ 0.3% nickel and 0.13% copper).



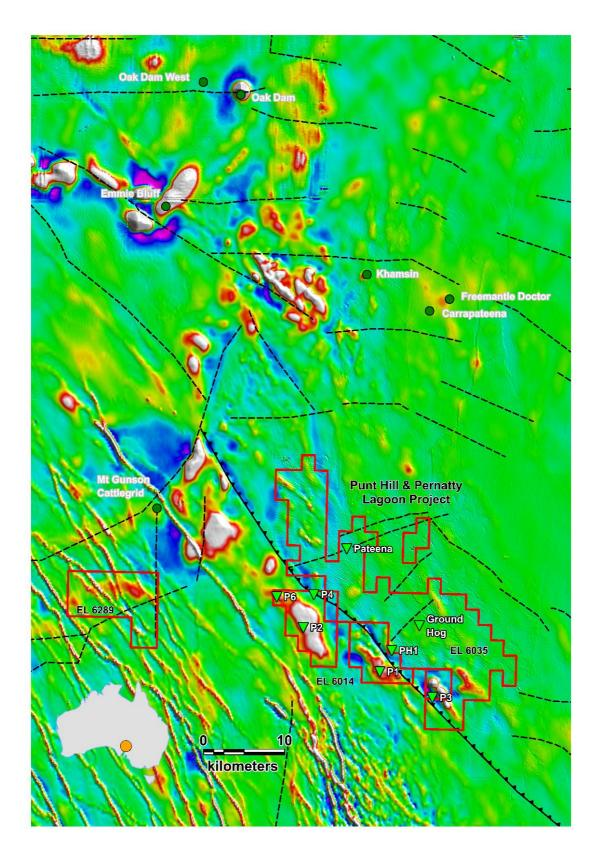
[Figure 11] Pardoo Project: Tenement locations on regional geology over greyscale magnetic image showing major structures with known nickel deposits and occurrences and the world class Hemi gold discovery.

Punt Hill and Pernatty Lagoon Projects: Copper-Gold-Zinc

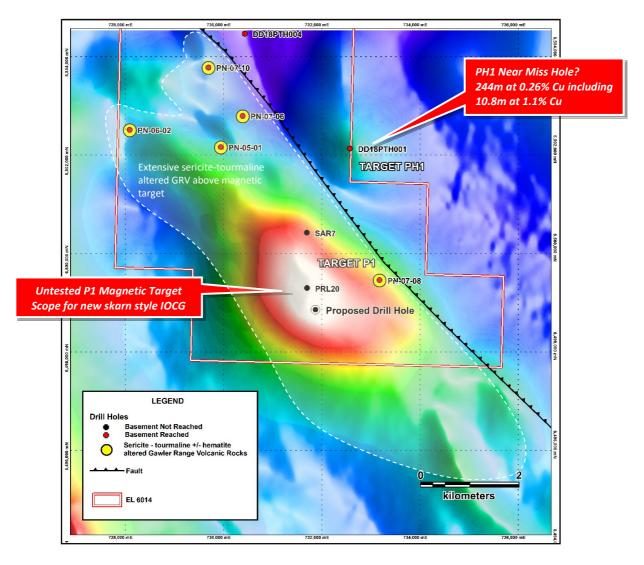
Gawler Craton SA

Step out drilling adjacent to historic drill holes with encouraging near-miss geology and geochemistry lead to the discovery of the exciting Oak Dam West deposit by BHP in late 2018. The discovery hole included a world class intercept of 438 metres grading 3.0% copper with 0.6 g/t gold. Recent step out drilling by Coda Minerals on the historic Emmie Bluff target has also reported encouraging visible copper mineralisation (Figure 12).

Red Metal's Pernatty Lagoon and Punt Hill projects are located 30 kilometres south of OZ Minerals' large Carrapateena copper-gold deposit and target magnetic skarn style deposits where the regional Iron Oxide Copper-Gold (IOCG) mineral systems invade carbonate host rock types (Figure 12). Several untested magnetic targets adjacent to potential near-miss drill holes have been identified for step-out drilling (e.g. Figure 13). Geophysical modelling and land access preparations for possible drilling in 2022 are underway.



[Figure 12] Punt Hill Project and Pernatty Lagoon Joint Venture Project: Total magnetic image showing the location of key targets on the Punt Hill and Pernatty Lagoon tenements and the nearby Carrapateena, Khamsin and Oak Dam copper and gold deposits.



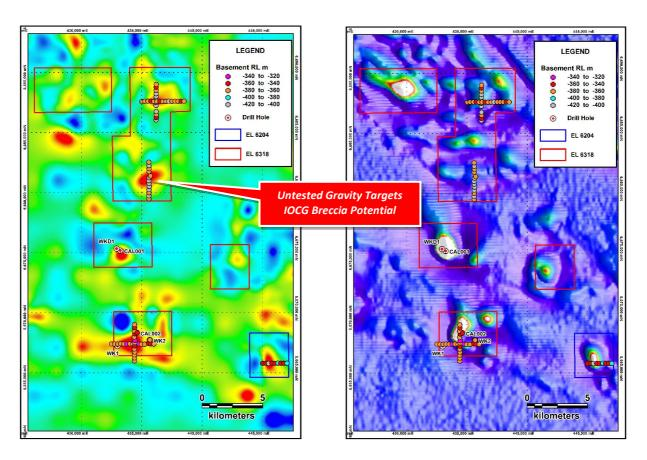
[Figure 13] Punt Hill and Pernatty Lagoon Project: P1 and PH1 target, RTP total magnetic image showing untested target P1. Surrounding holes terminated in strong phengitic sericite, tourmaline and hematite altered Gawler Range Volcanic (GRV) rocks. Copper sulphides in the area are associated with magnetic retrograde skarn mineral phases including magnetite and weakly magnetic hematite. The large P1 magnetic target remains untested by past drilling as SAR7 and PRL20 stopped short of the IOCG prospective basement rocks.

Callabonna Joint Venture Project: Copper-Gold

Curnamona Craton SA

Processing and modelling of passive seismic data collected over the key gravity targets suggests most are sourced from the underlaying basement geology, and are not likely to be false positive responses related to basement highs. As such, Red Metal speculate that the untested gravity-only targets could be sourced from hematite or iron silicate enriched rocks or IOCG breccia systems in the basement. Heritage surveying in preparation for proof-of-concept drill tests are planned.

Red Metal has long recognized the potential for large Iron Oxide Copper-Gold deposits (IOCG) along the northern margin to the Curnamona Province and several large magnetic and gravity targets in remote sand dune covered terrain remain to be tested for their copper-gold potential (Figure 12).



[Figure 14] Callabonna Joint Venture Project: Vertical gradient gravity image (left) and magnetic image (right) showing existing drill holes and the recent passive seismic lines with depth to basement estimates plotted thematically.

OTHER PROJECTS

Some of Red Metal's other projects are briefly summarised below in Table 1. There were no substantive exploration activities at the projects during the quarter.

[Table 1] Red Metal Limited: other projects.

Project	Description	Status
QUEENSLAND		
Emu Creek JV Cu-Au & Pb-Zn-Ag	Joint venture partner Chinova Resources Pty Ltd is seeking Iron Oxide Copper-Gold and Cannington style lead-zinc-silver within trucking distance of the Osborne Mine	Ongoing prospect evaluation
SOUTH AUSTRALIA		
<u>Barton</u> Zircon, Titanium	Large tonnage, low-grade heavy mineral sand deposit discovered in Eucla Basin near Iluka's Ambrosia zircon mine.	Seeking third party funding.
WESTERN AUSTRALIA		
<u>Nullarbor</u> Ni-Cu	Several significant gravity and magnetic targets in frontier terrains. Marginal cratonic/oceanic crust setting, known mafic/ultramafic intrusions.	Rank targets using low T SQUID ground electromagnetic surveying. Drill crews for Forrest target delayed.
NORTHERN TERRITORY		
<u>Mallapunyah</u> Pb-Zn-Ag & CuAgCo	Application on Aboriginal Land located within the McArthur Basin targeting zinc-lead-silver deposits similar to the giant McArthur River and Century mines as well as sedimentary-hosted styles of copper mineralisation. Recent success on the Teena project by Teck has highlighted the potential for additional deposits within this fertile terrain	Land access meeting planned
<u>Brunette Downs</u> CuAgCo and Pb-Zn-Ag	Recent interpretation of seismic line 19GA-B1 by Geoscience Australia and the Northern Territory Geological Survey (NTGS) has mapped base metal prospective, Isa Superbasin sediments adjacent to regionally significant basin margin faults – a key setting for giant copper and zinc deposits in both the Mount Isa and McArthur River regions. Red Metal are targeting these middle Proterozoic sequences for giant sediment-hosted copper- cobalt and zinc-lead-silver deposits.	NTGS infill gravity in progress. Trial magnetotelluric survey lines planned.

This announcement was authorised by the Board of Red Metal. For further information concerning Red Metal's operations and plans for the future please refer to the recently updated web site or contact Rob Rutherford, Managing Director at:

Phone +61 (0)2 9281-1805 www.redmetal.com.au

tord Klathe

Ampunt.

Rob Rutherford Managing Director

Russell Barwick Chairman

ADDENDUM TO MARCH 2022 QUARTERLY ACTIVITIES REPORT

ASX Additional Information

1. ASX Listing Rule 5.3.1: Exploration and Evaluation Expenditure (excluding staff costs and expenditure incurred by the Alliance) during the Quarter was \$203,000. Full details of exploration activity during the Quarter are set out in this report.

2. ASX Listing Rule 5.3.2: There were no substantive mining production and development activities during the Quarter.

3. ASX Listing Rule 5.3.5: Payments to related parties of the Company and their associates during the Quarter \$81,000: These payments relate to non-executive director's fees and the managing director's salary.

Table 1 - Granted exploration tenements held at the end of the Quarter are as follows:

Project	Tenement Reference	Company Interest %	Comment
Maronan	EPM 13368	100	
Corkwood	EPMs 13380, 26032, 27472, 27665, 27808	100	
Lawn Hill	EPMs 25902, 25905, 25985, 26157, 27179, 27224,	100	Refer note 1.
Gulf	EPMs 26434, 26436, 26654, 26655, 26656, 26657, 26672, 26674	100	Refer note 1.
Gidyea	EPMs 27308, 27309, 27567, 27568, 26569	100	
Three Ways	EPMs 26941, 26943, 26947, 27803		
Mount Skipper	EPM 19232	100	
Emu Creek JV	EPM 15385	100	Refer note 2.
Barton	EL 5888	100	
Callabonna JV	EL 6204, 6318	51	Refer note 3.
Pernatty Lagoon JV	EL 6014	90	Refer note 4.
Punt Hill	EL 6035	100	
Birthday Well	EL 6289	100	
Irindina	EL 27266	100	
Nullarbor	ELs 69/3428, 3433, 3436, 3437, 3438, 3439, 3441, 3595, 3596, 3602, 3603, 3783, 3784	100	
Yarrie	ELs 45/5185, 45/5186, 45/5186, 45/5225, 45/5236	100	Refer note 1
Pardoo	EL 45/5698, 45/5699	100	
Brunette Downs	ELs 32708, 32709, 32710, 32711, 32712, 32713, 32714	100	

Notes:

1. Greenfields Discovery Alliance Agreement between Red Metal (diluting to 49%) and OZ Minerals Limited (earning 51%). No change in interest during the quarter.

2. Joint venture between Red Metal (diluting to 30%) and Chinova Resources (Osborne) Pty Ltd (earning 70%). No change in interest during the quarter.

3. Joint venture between Red Metal (51% earning 70%) and Variscan Mines Limited (49% diluting to 30%). No change in interest during the quarter.

4. Joint venture between Red Metal (90%) and Havilah Resources NL (10%). No change of interest during the quarter.

Table 2 - Exploration tenements acquired or disposed of during the quarter are as follows:

Project	Tenement Reference	Status	Comment
Three Ways	EPM 26947	Relinquished	

Competent Persons Statement

The information in this report that relates to Exploration Results is based on and fairly represents information and supporting documentation compiled by Mr Robert Rutherford, who is a member of the Australian Institute of Geoscientists (AIG). Mr Rutherford is the Managing Director of the Company. Mr Rutherford has sufficient experience which is relevant to the style of mineralisation and type of deposit under consideration and to the activity which he is undertaking to qualify as a Competent Person as defined in the 2012 Edition of the "Australasian Code for Reporting of Exploration Results, Mineral Resources and Ore Reserves" (the JORC Code). Mr Rutherford consents to the inclusion in the report of the matters based on his information in the form and context in which it appears.

Appendix 5B

Mining exploration entity or oil and gas exploration entity quarterly cash flow report

Name of entity	
RED METAL LIMITED	
ABN	Quarter ended ("current quarter")
34 103 367 684	31 March 2022

Consolidated statement of cash flows		Current quarter \$A'000	Year to date (9 months) \$A'000
1.	Cash flows from operating activities		
1.1	Receipts from customers		
1.2	Payments for		
	(a) exploration & evaluation	(203)	(1,068)
	(b) development		
	(c) production		
	(d) staff costs	(110)	(497)
	(e) administration and corporate costs	(218)	(379)
1.3	Dividends received (see note 3)		
1.4	Interest received	-	-
1.5	Interest and other costs of finance paid	(6)	(13)
1.6	Income taxes paid		
1.7	Government grants and tax incentives	-	-
1.8	Other (provide details if material)		
	Project management and consulting fees received	98	467
	Other income	24	61
1.9	Net cash from / (used in) operating activities	(415)	(1,429)

2.	Cash flows from investing activities
2.1	Payments to acquire or for:
	(a) entities
	(b) tenements
	(c) property, plant and equipment
	(d) exploration & evaluation
	(e) investments

Consolidated statement of cash flows		Current quarter \$A'000	Year to date (9 months) \$A'000	
	(f) other non-current assets			
2.2	Proceeds from the disposal of:			
	(a) entities			
	(b) tenements			
	(c) property, plant and equipment			
	(d) investments			
	(e) other non-current assets			
2.3	Cash flows from loans to other entities			
2.4	Dividends received (see note 3)			
2.5	Other (provide details if material)			
	Alliance option fees received	-	300	
	Government exploration grant	-	200	
	Advances to Alliance	(28)	(197)	
	Reimbursements from Alliance	22	192	
	Bonds paid	-	(47)	
	Bonds recovered	-	19	
2.6	Net cash from / (used in) investing activities	(6)	467	

3.	Cash flows from financing activities
3.1	Proceeds from issues of equity securities (excluding convertible debt securities)
3.2	Proceeds from issue of convertible debt securities
3.3	Proceeds from exercise of options
3.4	Transaction costs related to issues of equity securities or convertible debt securities
3.5	Proceeds from borrowings
3.6	Repayment of borrowings
3.7	Transaction costs related to loans and borrowings
3.8	Dividends paid
3.9	Other (provide details if material)
3.10	Net cash from / (used in) financing activities

Consolidated statement of cash flows		Current quarter \$A'000	Year to date (9 months) \$A'000
4.	Net increase / (decrease) in cash and cash equivalents for the period		
4.1	Cash and cash equivalents at beginning of period	1,952	2,493
4.2	Net cash from / (used in) operating activities (item 1.9 above)	(415)	(1,429)
4.3	Net cash from / (used in) investing activities (item 2.6 above)	(6)	467
4.4	Net cash from / (used in) financing activities (item 3.10 above)	-	-
4.5	Effect of movement in exchange rates on cash held	-	-
4.6	Cash and cash equivalents at end of period	1,531	1,531

5.	Reconciliation of cash and cash equivalents at the end of the quarter (as shown in the consolidated statement of cash flows) to the related items in the accounts	Current quarter \$A'000	Previous quarter \$A'000
5.1	Bank balances	1,531	1,952
5.2	Call deposits		
5.3	Bank overdrafts		
5.4	Other (provide details)		
5.5	Cash and cash equivalents at end of quarter (should equal item 4.6 above)	1,531	1,952

6.	Payments to related parties of the entity and their associates	Current quarter \$A'000
6.1	Aggregate amount of payments to related parties and their associates included in item 1	81
6.2	Aggregate amount of payments to related parties and their associates included in item 2	
	if any amounts are shown in items 6.1 or 6.2, your quarterly activity report must includ ation for, such payments.	le a description of, and an

7.	Financing facilities Note: the term "facility' includes all forms of financing arrangements available to the entity. Add notes as necessary for an understanding of the sources of finance available to the entity.	Total facility amount at quarter end \$A'000	Amount drawn at quarter end \$A'000
7.1	Loan facilities	-	-
7.2	Credit standby arrangements	-	-
7.3	Other (please specify)	-	-
7.4	Total financing facilities	-	-
7.5	Unused financing facilities available at qu	arter end	-
7.6	Include in the box below a description of each facility above, including the lender, interest rate, maturity date and whether it is secured or unsecured. If any additional financing facilities have been entered into or are proposed to be entered into after quarter end, include a note providing details of those facilities as well.		

8.	Estim	nated cash available for future operating activities	\$A'000
8.1	Net ca	ash from / (used in) operating activities (item 1.9)	(415)
8.2	· ·	nents for exploration & evaluation classified as investing less) (item 2.1(d))	-
8.3	Total r	elevant outgoings (item 8.1 + item 8.2)	(415)
8.4	Cash a	and cash equivalents at quarter end (item 4.6)	1,531
8.5	Unuse	ed finance facilities available at quarter end (item 7.5)	-
8.6	Total a	available funding (item 8.4 + item 8.5)	1,531
8.7	Estimated quarters of funding available (item 8.6 divided by item 8.3)		3.7
	Note: if the entity has reported positive relevant outgoings (ie a net cash inflow) in item 8.3, answer item 8.7 as "N/A". Otherwise, a figure for the estimated quarters of funding available must be included in item 8.7.		
8.8	If item 8.7 is less than 2 quarters, please provide answers to the following questions:		
	8.8.1 Does the entity expect that it will continue to have the current level of net operating cash flows for the time being and, if not, why not?		
	Answer:		
	8.8.2 Has the entity taken any steps, or does it propose to take any steps, to raise further cash to fund its operations and, if so, what are those steps and how likely does it believe that they will be successful?		
	Answer:		

8.8.3 Does the entity expect to be able to continue its operations and to meet its business objectives and, if so, on what basis?

Answer:

Note: where item 8.7 is less than 2 quarters, all of questions 8.8.1, 8.8.2 and 8.8.3 above must be answered.

Compliance statement

- 1 This statement has been prepared in accordance with accounting standards and policies which comply with Listing Rule 19.11A.
- 2 This statement gives a true and fair view of the matters disclosed.

Date: April 2022

Authorised by the Board of Directors

Notes

- 1. This quarterly cash flow report and the accompanying activity report provide a basis for informing the market about the entity's activities for the past quarter, how they have been financed and the effect this has had on its cash position. An entity that wishes to disclose additional information over and above the minimum required under the Listing Rules is encouraged to do so.
- 2. If this quarterly cash flow report has been prepared in accordance with Australian Accounting Standards, the definitions in, and provisions of, AASB 6: Exploration for and Evaluation of Mineral Resources and AASB 107: Statement of Cash Flows apply to this report. If this quarterly cash flow report has been prepared in accordance with other accounting standards agreed by ASX pursuant to Listing Rule 19.11A, the corresponding equivalent standards apply to this report.
- 3. Dividends received may be classified either as cash flows from operating activities or cash flows from investing activities, depending on the accounting policy of the entity.
- 4. If this report has been authorised for release to the market by your board of directors, you can insert here: "By the board". If it has been authorised for release to the market by a committee of your board of directors, you can insert here: "By the [name of board committee – eg Audit and Risk Committee]". If it has been authorised for release to the market by a disclosure committee, you can insert here: "By the Disclosure Committee".
- 5. If this report has been authorised for release to the market by your board of directors and you wish to hold yourself out as complying with recommendation 4.2 of the ASX Corporate Governance Council's Corporate Governance Principles and Recommendations, the board should have received a declaration from its CEO and CFO that, in their opinion, the financial records of the entity have been properly maintained, that this report complies with the appropriate accounting standards and gives a true and fair view of the cash flows of the entity, and that their opinion has been formed on the basis of a sound system of risk management and internal control which is operating effectively.